

HARRISBURG DEVELOPMENT LAND





472ND AVENUE & 273RD STREET HARRISBURG, SD



**144.5 ACRES** 



\$65,340/AC

- Development land adjacent to Harrisburg City limits on the corner of Louise Avenue and Highway 110.
- Roughly one (1) mile from the Harrisburg I-29 Exit.
- Currently zoned A1 Agriculture.
- Three (3) building eligibilities.
- Located near Bakker Crossing Golf Course and Harrisburg Elementary School.

#### **ROB FAGNAN, SIOR**

rob@benderco.com 605-521-5444

#### **REGGIE KUIPERS, SIOR**

reggie@benderco.com 605-496-2966



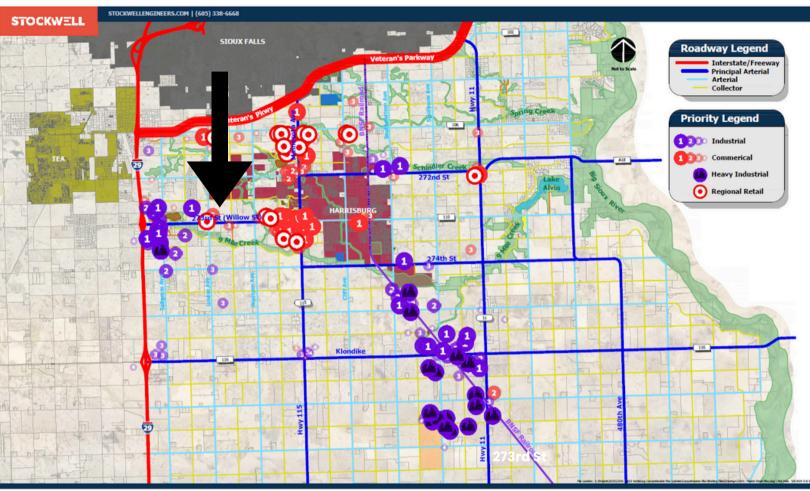


#### HARRISBURG DEVELOPMENT LAND





#### HARRISBURG COMPREHENSIVE PLAN



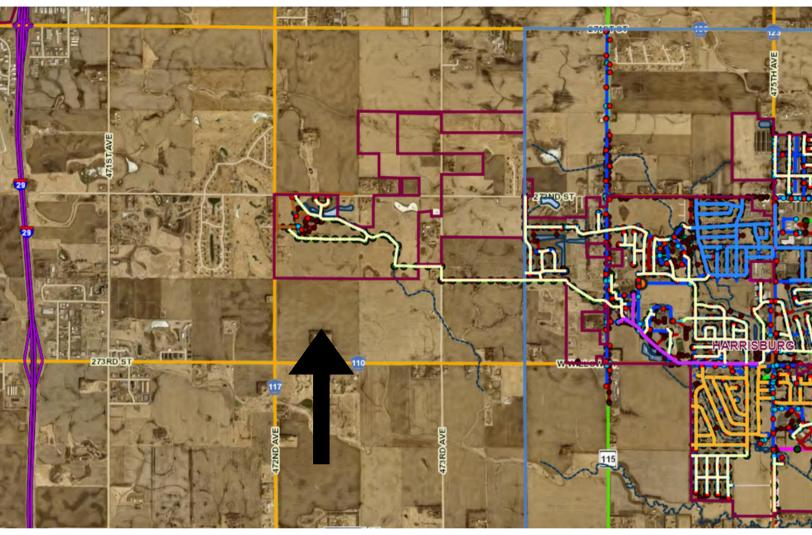
Harrisburg Comprehensive Plan Stakeholder Input






#### HARRISBURG UTILITY MAP

 $\Box$ 







### HARRISBURG DEVELOPMENT LAND





#### HARRISBURG DEVELOPMENT LAND

